



### SHARING SOLAR DATA WITH ESCAPE AND SOLARNET

Véronique Delouille, Benjamin Mampaey, Bogdan Nicula, Jesse Andries, Robbe Vansintjan, Judith de Patoul Royal Observatory of Belgium (ROB/ORB/KSB)

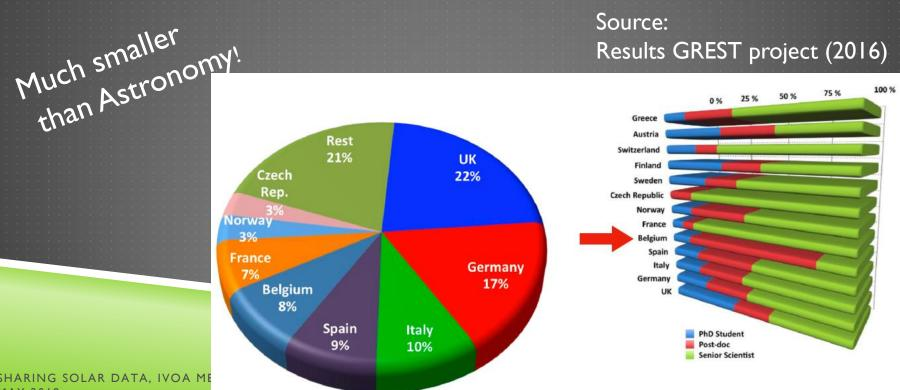
SHARING SOLAR DATA, IVOA MEETING 13 MAY 2019

 $\star \star \star \star \star$ 

 $\star \star \star \star$ 

SOLAR PHYSICS COMMUNITY: FACT SHEET ►~615 European Solar physicists About the same in USA + Japan, South Korea, China

### Source: Results GREST project (2016)



SHARING SOLAR DATA, IVOA ME MAY 2019

### SOLAR PHYSICS COMMUNITY SPLIT IN GROUND-BASED VS SPACE-BASED

European solar telescope (EST) is the next generation large aperture (4m) telescope for solar physics, to be built in Canary Island Since 2016, EST is part of the ESFRI roadmap **EST** takes part in ESCAPE

 Mostly driven by three main Space Agencies:
ESA / NASA / JAXA

## PROCESSING SOLAR IMAGE

FITS format almost a standard, but FITS keywords (metadata) far from being standardized, esp. for ground based data

Difference with astronomy: we catch the dynamics of the Sun in all its details

Image series (movies) and event databases are important

Besides a few exceptions, event databases are still far from being FAIR

Since 2010, explosion in data volumes, dictating the need for automated processing (machine learning)

Event databases populated by output of image processing algorithms running in real time on solar data

### SOLARNET: ACHIEVEMENTS STANDARDISATION

### FP7 SOLARNET (2013-2017)

Recommendation for FITS metadata in case of space-based or ground-based observations (Stein Haugan)

Development of a prototype of a Solar Virtual Observatory, as an entry point to access different data sets and catalogues

### H2020 SOLARNET (2019-2022)

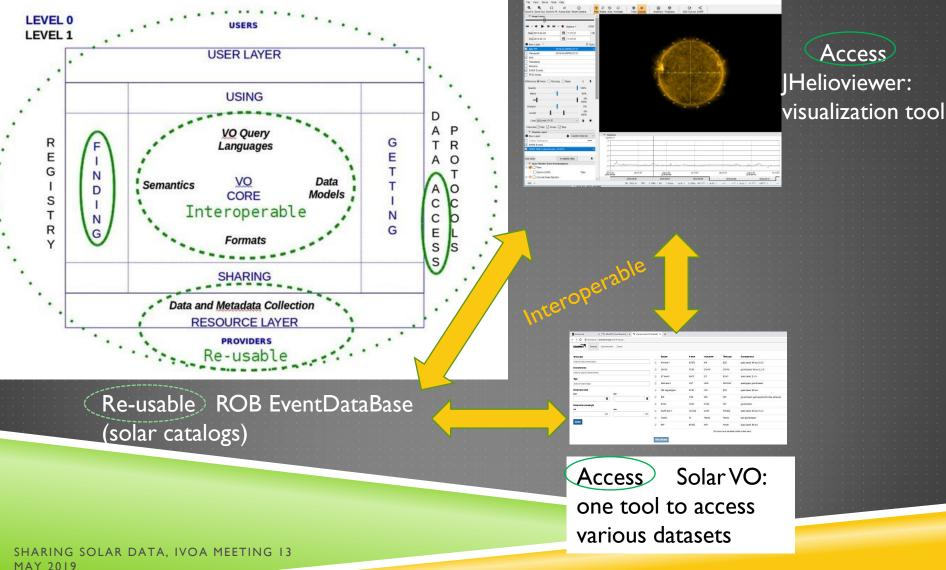
 Continue to provide SOLARNET recommendation for metadata

Turn the prototype Solar VO into an operational tool

ESCAPE: MAKE THE DATA FAIR, CONNECT TO EUROPEAN OPEN SCIENCE CLOUD Foreseen contributions from ROB Data access and visualization tools : use (more) **IVOA** standards Interoperability between data access (FITS files) and data visualization tool Strengthen use of UCD, with the help a.o. of SOLARNET colleagues taking part in ESCAPE

SHARING SOLAR DATA, IVOA MEETING 13 May 2019

## CONNECTION BETWEEN EVENT CATALOGS, VISUALIZATION, AND DATA ACCESS TOOL



## SOLAR EVENT/FEATURE CATALOGS

Many catalogs of solar features and events exist, each with its own output format:

- VOEvent (standard vI.II) used in Heliophysical Event Knowledge base (HEK), LMSAL, US
- VOTable used in Heliophysics Feature Catalog (ObsParis)

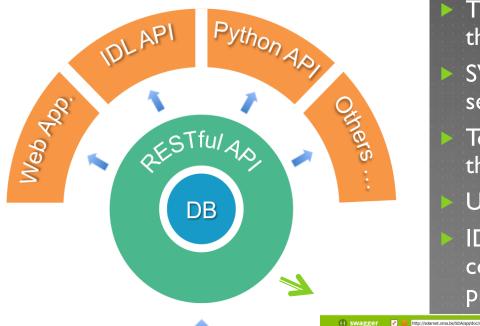
Custom-designed database (ROB/SIDC)

A same algorithm sometimes runs on different platforms, essentially giving the same catalog but with different formats and parameter names

Objective: (more) harmonization

## DATA ACCESS: SOLAR VIRTUAL OBSERVATORY

### http://solarnet.oma.be/





SHARING SOLAR DATA, IVOA MEETING 13 MAY 2019

aia_lev1	Show/Hide   List Operations   Expand Operations   Raw
Gtt /SDA/api/v1/metadata/aia_lev1/	Retrieve a list of aia lev1s
Post /SDA/api/v1/metadata/aia_lev1/	Create a new aia lev1
GET /SDA/api/v1/metadata/aia_lev1/{oid}/	Retrieve a single aia lev1 by ID
Pur /SDA/api/v1/metadata/aia_lev1/{oid}/	Update an existing aia levi
DELITE /SDA/api/v1/metadata/aia_lev1/{oid}/	Delete an existing ala lev1
characteristic	Show/Hide   List Operations   Expand Operations   Raw
chrotel	Show/Hide   List Operations   Expand Operations   Rav
GET /SDA/api/v1/metadata/chrotel/	Retrieve a list of chrotel
Post /SDA/api/v1/metadata/chrotel/	Create a new chrote
GET /SDA/api/v1/metadata/chrotel/{oid}/	Retrieve a single chrotel by IC
PUT /SDA/api/v1/metadata/chrotel/{oid}/	Update an existing chrote
DELETE /SDA/api/v1/metadata/chrotel/{oid}/	Delete an existing chrote
data_location	Show/Hide List Operations Expand Operations Rav
GET /SDA/api/v1/data_location/	Retrieve a list of data location
POST /SDA/api/v1/data_location/	Create a new data location
GET /SDA/api/v1/data location/{id}/	Retrieve a single data location by II

The data are hosted on the servers of the data providers.

- SVO collect the metadata into a central searchable database.
- To interface with the database we use the **RESTful** API

User friendly web App

IDL and Python API to make more complex searches and to be used in programs and scripts.

## DATASETS

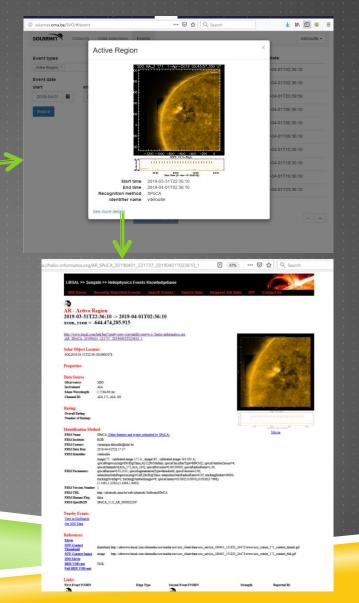
Only a few datasets at the moment (prototype) but possibility to do search based on characteristics (ground-based, Full Sun, partial sun, EUV, ...) and tags (moon transit, planet transit, test data, etc,...)

i solarnet.oma	.be/SVO/#/dat	taset				⊌	र Search	
SOLARNET	Datasets	Data	selections Events					
Telescopes				Dataset	# Items	Instrument	Telescope	Characteristics
select or search t	elescopes			AIA level 1	501672	AIA	SDO	space based, full sun, E.U.V.
Characteristics	characteristics			ChroTel	70199	ChroTel	ChroTel	ground based, full sun, E.U.V.
Tags			EIT level 0	36470	EIT	SOHO	space based, E.U.V.	
select or search t	ags			GRIS level 1	1637	GRIS	GREGOR	spectograph, ground based
Observation dat	e			HMI magnetogram	50181	HMI	SDO	space based, full sun
start			end 📷	IBIS	1396	IBIS	DST	ground based, spectropolarimetric data, partial su
Observation way	velength			ROSA	12639	ROSA	DST	ground based
min	▼ r	ım	max	SWAP level 1	1231849	SWAP	PROBA2	space based, full sun, E.U.V.
	•		• 11111	Themis	15	Themis	Themis	test, ground based
Search				XRT	891952	XRT	Hinode	space based, full sun

Click on any row to see dataset content or refine search

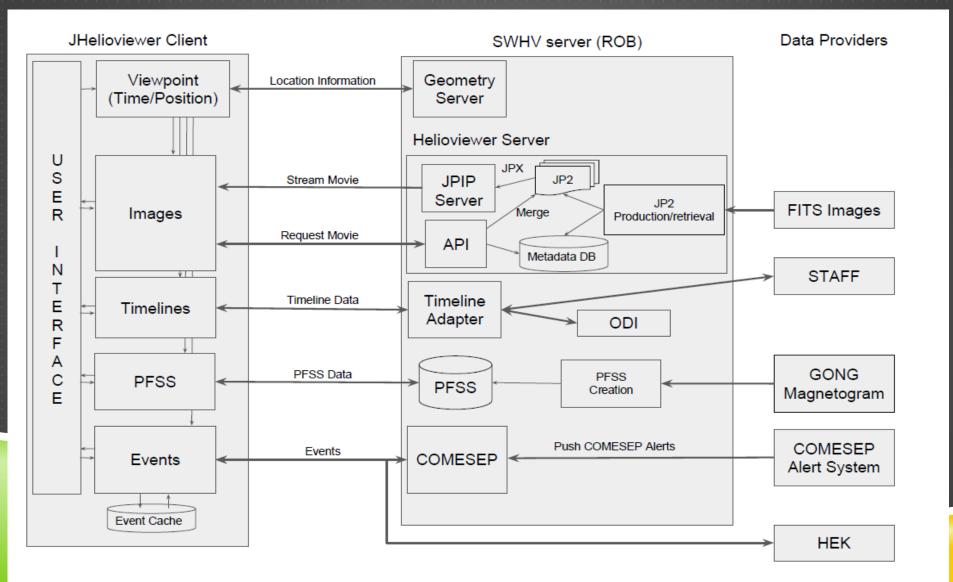
## EVENTS: API TO LINK TO THE HEK

Event date     end     Characterization       2019-04-01     2019-05-10     2019-05-10     Characterization       Search     Active	Start date       Region     2019-03-31T22:36:10       Region     2019-03-31T22:36:10       Region     2019-04-01T00:00:00       Region     2019-04-01T00:36:10	2019-04-01T02:36:10
ent date Active   art end   2019-04-01 2019-05-1(   arch Active	Region 2019-03-31T22:36:10 Region 2019-04-01T00:00:00	2019-04-01T02:36:10
art     end     Active       2019-04-01     2019-05-1(     Active       Bearch     Active	Region 2019-04-01T00:00:00	
Search Active	-	2019-04-01T23:59:59
	Region 2019-04-01T02:36:10	
☐ Active		2019-04-01T06:36:10
	Region 2019-04-01T02:36:10	2019-04-01T06:36:10
☐ Active	Region 2019-04-01T06:36:10	2019-04-01T09:36:10
☐ Active	Region 2019-04-01T10:36:10	2019-04-01T15:36:10
☐ Active	Region 2019-04-01T15:36:10	2019-04-01T19:36:10
☐ Active	Region 2019-04-01T15:36:10	2019-04-01T19:36:10
□ Active	Region 2019-04-01T19:36:10	2019-04-01T23:36:10
	Click on any row to se	e event details
Search over	apping	$\leftarrow ] \rightarrow$

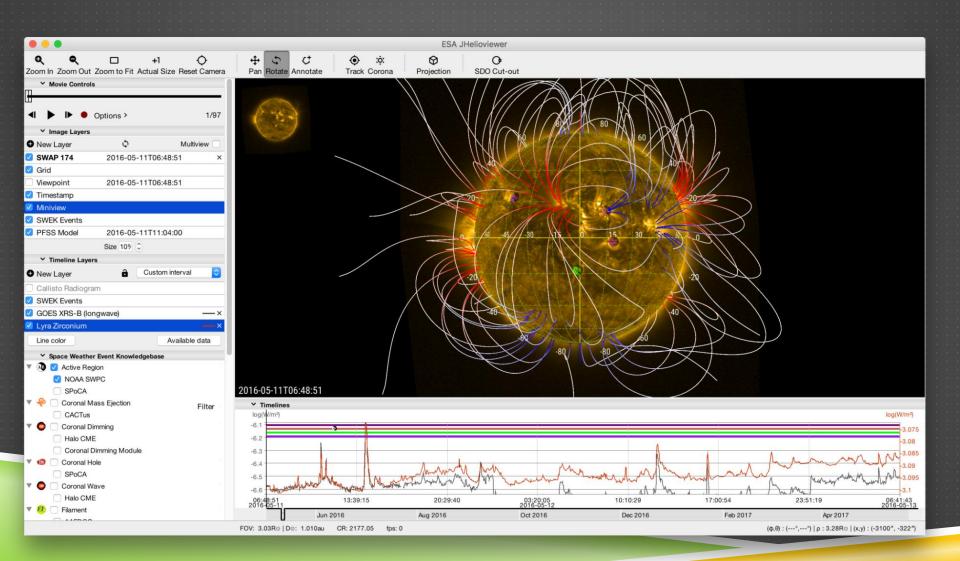


## DATA VISUALIZATION: JHELIOVIEWER

### https://www.jhelioviewer.org/



## **OVERVIEW CAPABILITIES FROM JHELIOVIEWER**

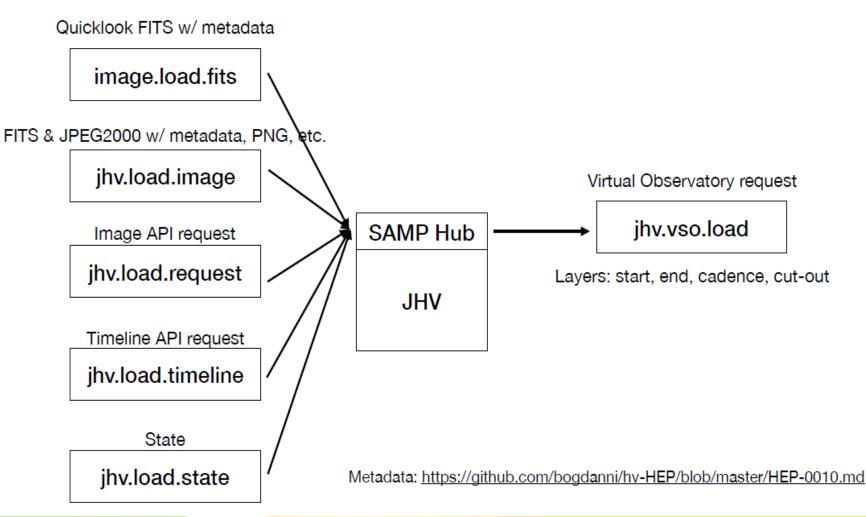


#### SHARING SOLAR DATA, IVOA MEETING 13 MAY 2019

## JHELIOVIEWER & SAMP

Sources: SAOImage DS9, ESA SSA, web, Helioviewer API, etc.

Implementations: SunPy, SolarSoft IDL



### IN THE FUTURE: JHelioviewer

Modify JHelioviewer to support TAP in order to search and retrieve data

Primary Targets:

Solar Orbiter data archiveEvent Database from ROB

Programmatic question: Size of effort to implement a TAP service?

### Solar VO

Build a TAP service layer around the RESTful API (possibly using DaCHS) Versioning: if a field in table A is pointing to a key in the other table B: what if A or B are updated independently? concept of "ownership" of the link: this is the Element that owns the link which decides on its update

SHARING SOLAR DA MAY 2019

### **RECOMMENDATION FOR FITS KEYWORD & UCD**

## SOLARNET FITS keyword (Haugan, 2017): origin, acquisition,...

- PROJECT: Name(s) of the project(s) affiliated with the data
- MISSION: Typically used only in space-based settings
- OBSRVTRY: Name of the observatory
- **TELESCOP:** Name of the telescope.
- TELCONFG: Telescope configuration.
- INSTRUME: Name of the instrument.
- CAMERA: Name of the camera.
- FILTER: Name(s) of the filter(s) used during the observation.
- DETECTOR: Name of the detector.
- OBS\_MODE: A string identifying operation mode
- SETTINGS: Other settings "parameter I = n, ...
- OBSERVER: Who acquired the data.
- PLANNER: Observation planner(s).
- REQUESTR: Who requested this particular observation.

### UCD may provide ideas for new FITS keywords recommendation

### Corresponding UCD (Version I.3)

- PROJECT:
- MISSION: instr.obsty
- OBSRVTRY: instr.obsty
- TELESCOP: instr.tel
- TELCONFG:
- INSTRUME: instr
- CAMERA:
- FILTER: instr.filter
- DETECTOR: instr.det
- OBS\_MODE: phys.? Instr.setup?

Q Linstr

E l instr.background

Q | instr.bandpass

- SETTINGS:,
- OBSERVER:
- PLANNER: REOUESTR:

Q | instr.bandwidth Q | instr.baseline S | instr.beam Q | instr.calib S | instr.det Q | instr.det.noise O Linstr det nsf Q | instr.det.ge Q | instr.dispersion Q | instr.experiment S | instr.filter S | instr.fov S | instr.obstv Q Linstr obsty seeing Q | instr.offset Q instr.order Q | instr.param S | instr.pixel S | instr.plate Q | instr.plate.emulsion Q | instr.precision Q | instr.rmsf O Linstr saturation Q | instr.scale Q instr.sensitivity

Q instruset

#### Instrument Instrumental background Bandpass (e.g.: band name) of instrument Bandwidth of the instrument Baseline for interferometry Beam Calibration parameter Detector Instrument noise Point Spread Function Quantum efficiency Dispersion of a spectrograph Experiment or group of instruments Filter Field of view Observatory, satellite, mission Seeina Offset angle respect to main direction of observation Spectral order in a spectrograph Various instrumental parameters Pixel (default size: angular) Photographic plate Plate emulsion Instrument precision Rotation Measure Spread Function Instrument saturation threshold Instrument scale (for CCD, plate, image) Instrument sensitivity, detection threshold Instrument configuration or setur

SHARING SOLAR DATA, IVOA MEETING 13 MAY 2019

# RECOMMENDATION FOR FITS KEYWORD & UCD-I+

SOLARNET FITS keywords: data statistics

- DATAMIN : the minimum data value
- DATAMAX : the maximum data value
- DATAMEAN : the average data value
- DATAMEDN : the median data value.
- DATARMS : the RMS deviation from the mean
- DATAKURT : the kurtosis
- DATASKEW : the skewness

### UCD-I+

- DATAMIN : stat.min
- DATAMAX : stat.max
- DATAMEAN : stat.mean
- DATAMEDN : stat.median
- DATARMS : stat.rms
- DATAKURT : stat.kurt ?
- DATASKEW : stat.skew?

SOLARNET keywords may provide ideas for new UCD-I+ names

## EVENT/FEATURE CATALOGS: METADATA STANDARD?

### Active Region catalog in HEK (part)

Event Probability Event Importance

•	Event_Probability Event_In	iportance
	Event_Type	KB_ArchivDate KB_ArchivID
	KB_Archivist	KB_ArchivURL
	Event_CoordSys Event_Co	ordUnit Event_EndTime
	Event_StartTime	Event_Expires Event_Coord1
	Event_Coord2	Event_Coord3
	Event_MapURL	Event_MaskURL
	Event_PeakTime	Event_CIError
	Event_C2Error	Event_ClippedSpatial
	Event_ClippedTemporal	Event_TestFlag
	Event_Description	FRM_Contact
	FRM_DateRun	FRM_HumanFlag
	FRM_Identifier	FRM_Institute
	FRM_Name	FRM_ParamSet
	FRM_VersionNumber	FRM_URL
	FRM_SpecificID	OBS_Observatory
	OBS_ChannellD	OBS_Instrument
	OBS_MeanWavel	OBS_Wave!Unit
•	Bound_CCStartCl	

- Bound\_CCStartC2
- Bound\_ChainCode
- BoundBox\_C2LL
- BoundBox\_C2UR

IVOA MEETING, 12-17 MAY 2019

BoundBox\_CILL BoundBox\_CIUR ChainCodeType Active Region catalog in HFC (part)

FRC INFO ID OBSERVATIONS ID OBSERVATIONS ID T FEAT DATE ► FEAT DATE PREV FEAT X ARCSEC ► FEAT Y ARCSEC FEAT X PIX ▶ FEAT Y PIX FEAT HG LONG DEG ▶ FEAT HG LAT DEG FEAT CARR LONG DEG FEAT CARR LAT DEG FEAT AREA PIX FEAT AREA MM2 FEAT AREA DEG2 BR X0 ARCSEC BR Y0 ARCSEC BR XI ARCSEC BR YI ARCSEC BR X2 ARCSEC BR X2 ARCSEC BR X3 ARCSEC

### Not a single name in common!

Difficult to change the names themselves (history etc...), but whenever possible should associate the corresponding Unified content descriptor Need for UCD in VOEVent