### Intro to the IVOA

Interop meeting 25-29 April 2022

Ada Nebot







Observatoire astronomique

de Strasbourg | ObAS

ada.nebot@astro.unistra.fr

## The VO and the IVOA: what?

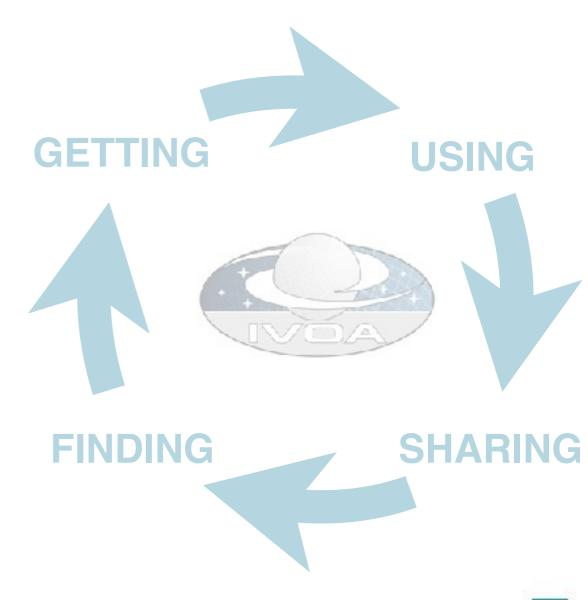
"A multi-wavelength digital sky that can be searched, visualised and analysed in new and innovative ways" P. Fabianno

#### What is the Virtual Observatory?

 Framework for astronomical datasets, tools, services to work together in a seamless way

## What is the International Virtual Observatory Alliance?

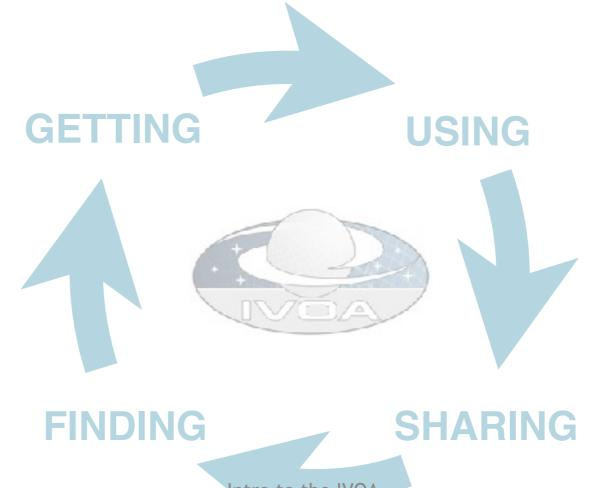
- A science driven organisation that builds the technical standards
- A place for discussing and sharing VO ideas and technology to enable science
- Promoting and publicising the VO



# □ The VO and the IVOA: why?

#### **Clear benefits**

- Growth in the scientific return of data
- Capability to discover and fuse multiple data sets
- Application of the VO in planning new observations and observing strategies



## □ The VO and the IVOA: who?

#### Who is the IVOA?

http://ivoa.net/

- 5 Committees: Exec, Tech Coordination, Standards & processes, Media, Science priorities
- 6 Working Groups (WG): Applications, access, models, grid & web services, registry, semantics
- 8 Interest Groups (IG): Time-domain, radio, solar system, education, data curation, knowledge & discovery, theory, operations

#### Want to get involved?

- Meetings: 2 interoperability meetings per year
- Register to email lists: <a href="https://www.ivoa.net/members/index.html">https://www.ivoa.net/members/index.html</a>
- GitHub: <a href="https://github.com/ivoa-std">https://github.com/ivoa-std</a>
- Slack: <a href="https://join.slack.com/t/ivoa/shared\_invite/zt-17kd0v93b-b32~KReWd1T96gDyYFDLPQ">https://join.slack.com/t/ivoa/shared\_invite/zt-17kd0v93b-b32~KReWd1T96gDyYFDLPQ</a>
- Don't know where to start? Email any chair/vice-chair of a IG/WG, CSP

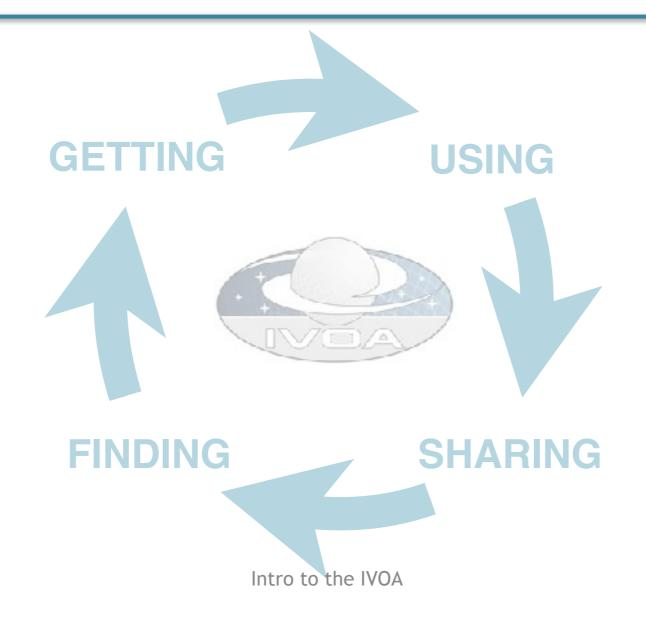
## □ The VO and the IVOA: where?

Existing global framework: populated by major data providers (space and ground based) that is heavily used by the community (e.g. Gaia data access is fully VO)



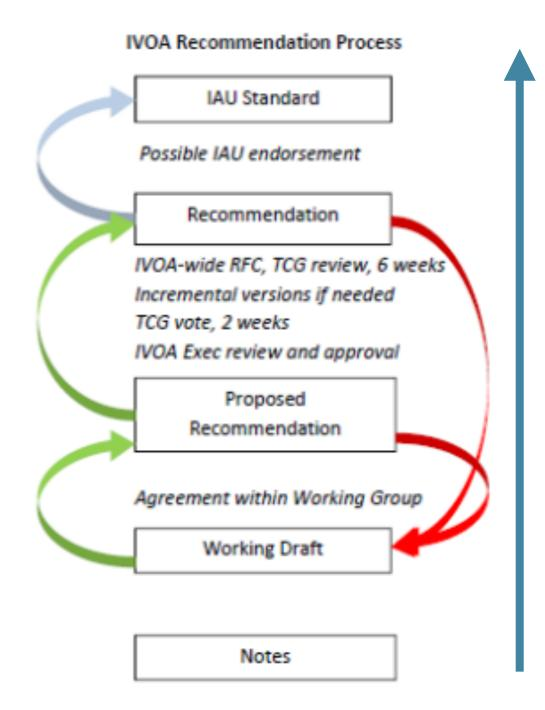
## □ The VO and the IVOA: how?

Through the development and adoption of common standards scientifically driven, as an international community effort where astronomers, software engineers and documentalists are involved



#### IVOA development process of standards

- Build IVOA standards to match users needs:
  - Find and report the community needs
  - Find and report gaps in the existing standards
  - Propose new ways to fill the gaps
  - Implement & validate
  - Standardise when consensus is reached



https://www.ivoa.net/documents/DocStd/index.html

## □ OK, but where do I start?

A good starting point to newcomers to the IVOA: the architecture document

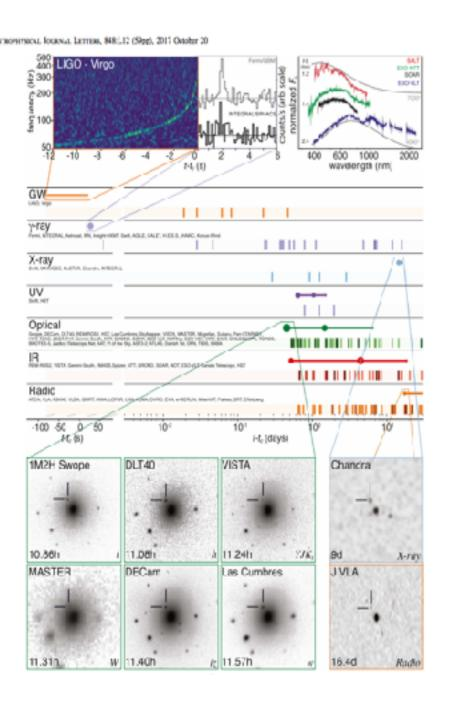
https://www.ivoa.net/documents/IVOAArchitecture/20211101/index.html

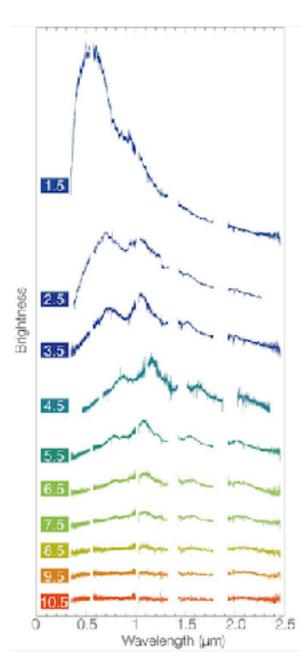
#### Things to keep in mind:

- The IVOA will not answer your scientific questions nor will it ask the questions for you
- The IVOA provides you with common formats and common ways of describing and accessing the data which when adopted will ease your work

Let's see it with an example

### VO in the multi-messenger landscape





- Multi-wavelength / messenger approach is needed - different data types
- Follow-up observations and reaction time for that can be crucial - alerts
- Analysis, Visualisation & navigation through the data
- Coordination & transmission of information

The IVOA should match user's needs

### Some selected standards

- 1. **VOTable** the format for tabular data for allowing interoperability (coosys, timesys, ucd, utype, VOunits, datalink).
- 2. HiPS more than a format for images tailored for large data volumes
- 3. Search for data:
  - Cone search spatial + temporal search
  - MOC spatial and temporal indexing for large data volumes and more complex areas in the sky
  - TAP + ADQL Table Access Protocol & astronomical data query language
  - ObsCore & ObsTAP description of observations
- 4. Planning of observations:
  - ObjVisSAP visibility of object to plan observations
  - ObsLocTAP facilitate coordination of observations
  - Facilities / observatory list (under dev.)
- 5. Alerts: VOEvents
- 6. ... many more! SLAP, SIAP, SSA, Provenance, SAMP... each tailored to specific use cases

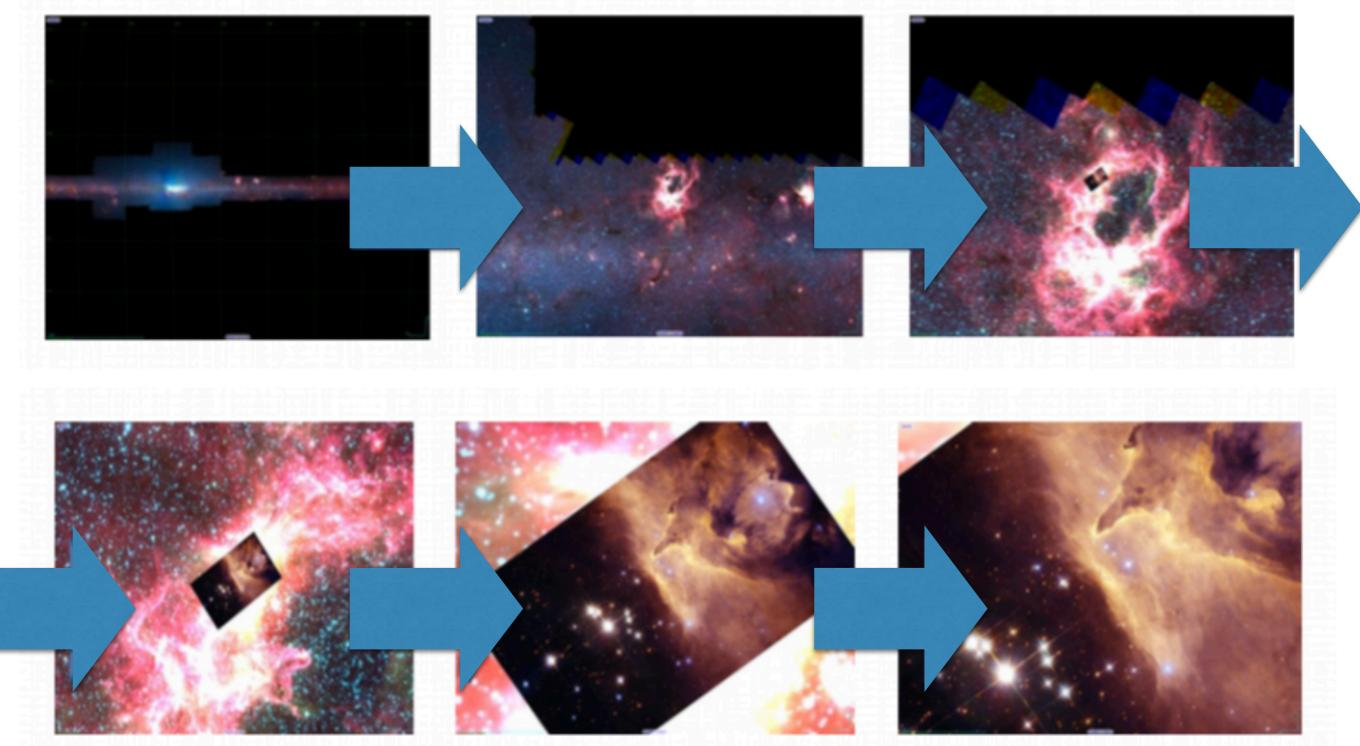
### □ VOTable: format for tabular data

Standardisation of coordinate system annotation (time and space), UCD, utypes, VOUnits, datalink

- COOSYS ("ICRS", "eq\_FK5",...)
- TIMESYS (scale: TT, TAI, ..., refposition: barycenter,... timeorigin: JD, MJD,...)
- Unified Content Descriptor (UCD): controlled vocabulary for describing astronomical data quantities - related to the nature of the values
- **UTypes:** relationship between the columns and the data model components **VOUnits:** units expressed as a simplified text label (e.g. m.s-2 instead of m s<sup>-2</sup>)
- Datalink: links to other associated data

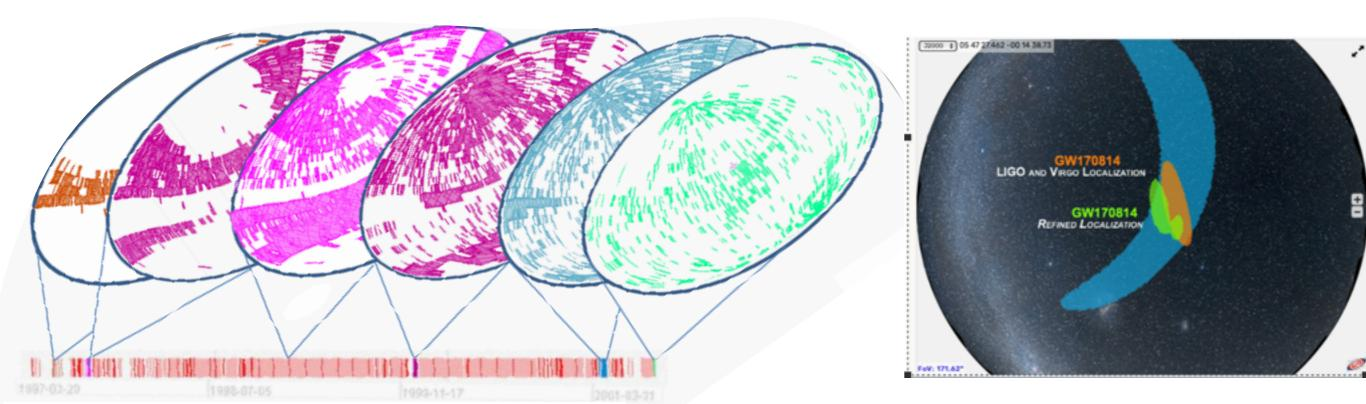
#### ☐ HiPS: Hierarchical image Progressive Survey

 A hierarchical scheme for the description, storage and access of sky survey data



## Search: know where & when

- Cone search extension to add a time interval for search in catalogs
- MOC: Search by temporal+spatial coverage of surveys for the more complicated areas



### TAP & ADQL

- Table Access Protocol (TAP) defines a service protocol for accessing general table data, including astronomical catalogs as well as general database tables. Access is provided for both database and table metadata as well as for actual table data.
- Astronomical Data Query Language (ADQL) Based on Structured Query Language (SQL) with special restrictions and extensions in order to support generic and astronomy specific operations

```
SELECT DISTANCE(
POINT('ICRS', 266.41683, -29.00781),
POINT('ICRS', ra, dec)) AS dist, *
FROM gaiaedr3.gaia_source
WHERE 1=CONTAINS(
POINT('ICRS', 266.41683, -29.00781),
CIRCLE('ICRS', ra, dec, 0.08333333))
ORDER BY dist ASC
```

25/04/2022

### ObsCore & ObsTAP

• Goal: "we need to give data providers a set of metadata attributes that they can easily map to their database system in order to support queries of the sort listed below."

- Science cases:
  - Support multi-wavelength as well as positional and temporal searches.
  - Support any type of science data product (image, cube, spectrum, time series, instrumental data, etc.).
  - Directly support the sorts of file content typically found in archives (FITS, VOTable, compressed files, instrumental data, etc.).

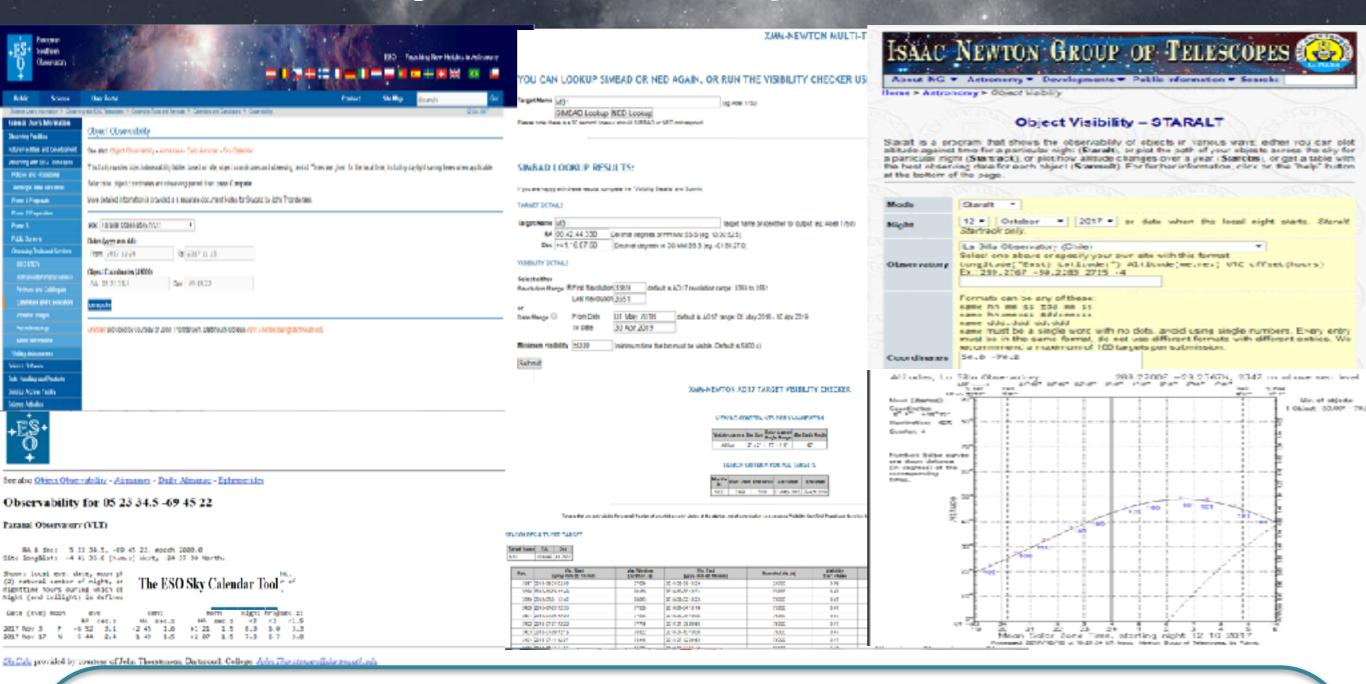
ObsCore & ObsTAP are Key IVOA standards for searching, finding and combining all sorts of data and allow for interoperability

## □ ObsCore & ObsTAP

- Map the METADATA of your project data into ObsCore Keywords
- Set a TAP Service
- Register it! —> "The yellow pages of the IVOA"

Search, find, and combine the data coming from multiple missions

# Visibility of an object



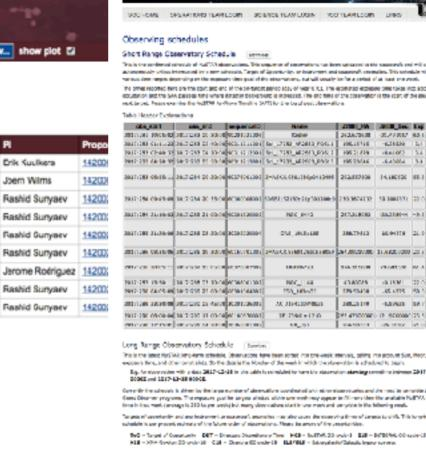
Different services have different inputs / outputs


Facilitate the work by having some level of standardised input / output

Object Visibility Simple Access Protocol, Aitor Ibarra, Richard Saxton, Jesús Salgado et al. 2020 <a href="http://www.ivoa.net/documents/ObjVisSAP/index.html">http://www.ivoa.net/documents/ObjVisSAP/index.html</a>

## Coordination of observations







The Charteent Schoolus place an evention of advaluted observations covering the time range from the goad week-untilities appointing. 2:4 weeks.

Background: The planning and schoolusing presedure is described in New LL of the Publics and Presedures. In addition, the presess affected line (NAMI Hearter coveryance) is described in N. public tourisons schooling presedure in the schoolung in the schoolung in the schoolung in the schoolung in the schoolu

1872 2017-10-11 15:00:12 2017-10-11 17:38:07

H	OM Bur. Ko	RG52 Dur. Ke	PGSI Dun Ho	MOSS Dur. Ke	NCSI Dux He	PM Dur Ks	Prime limit.	UTC Doe End yygy mm- dd th::mm:sa	UTC Obs Start yyry mm- od th mrs: ss	PA dd6.6c	DEC 6COMMON	NA Nicomae	Targel Have	Olio Id.	leve #
Note: Secretar	18.3	18.2	18.2	18.1	18.1	67	EPC	0917 16 30 99:54:26	2017 10 20 19:34-26	M.63	-37:46:57	0824:07	ESCIQ1B-COX6	0805190401	1276
Favora	10.3	11.0	11.0	10.3	16.9	9.5	670	18:20:13	2317-13-29 95:00-13	16.00	-00.04.17	09:21:40	110 111009	0801010001	1071
Previ James Xhite- Newton MA	17.5	45.0	46.6	44.3	44.9	44.5	MGS	0917-15:39 14:08:21	2017.10-29 31-21-11	112.00	-40:00:36	08:00:40	zen hapen	0001301201	iD1
Guido- Rosalto	26.R	26.0	93.E	26.9	96.6	26.6	ERC	2917-16-26	2917-10-26 15:44-35	119.93	K15/43/17	102714	0965 102718.77535821	0807990401	127%
Nathan Secret	12.3	19.0	12.0	12.3	12.8	11.5	E°C	1466.63	2017-10-28	91.37	+09,45,58	cras.ar	2072017.80-3HG08.D	0803240801	1271
Ferrick Savanago	43.7	41.0	44.6	44.9	44.8	434	ERC	2917-10-26 9100'347	2017-10-27	196.67	Æ7:90:08	6457:23	0451-6719	0801990801	127%
Patrick Severage	423	48.7	66.5	43.5	429	425		12:01:47	2017-40-36 20:08:47	136.62	4900034	00/08/20	0445-6903	0807990401	เขา
Guido	:73	37.6	12.6	37.1	12.4	18.5	EPC	2917-10-26	2317-10-26	101.78	+01/48/48	08:24:19	3058	0803042401	1271

What object has been (or will be) observed when and in which wavelength?

Observation Locator Table Access Protocol, Aitor Ibarra, Jesús Salgado et al. 2021

#### VOEvent: Sky Event Reporting Metadata

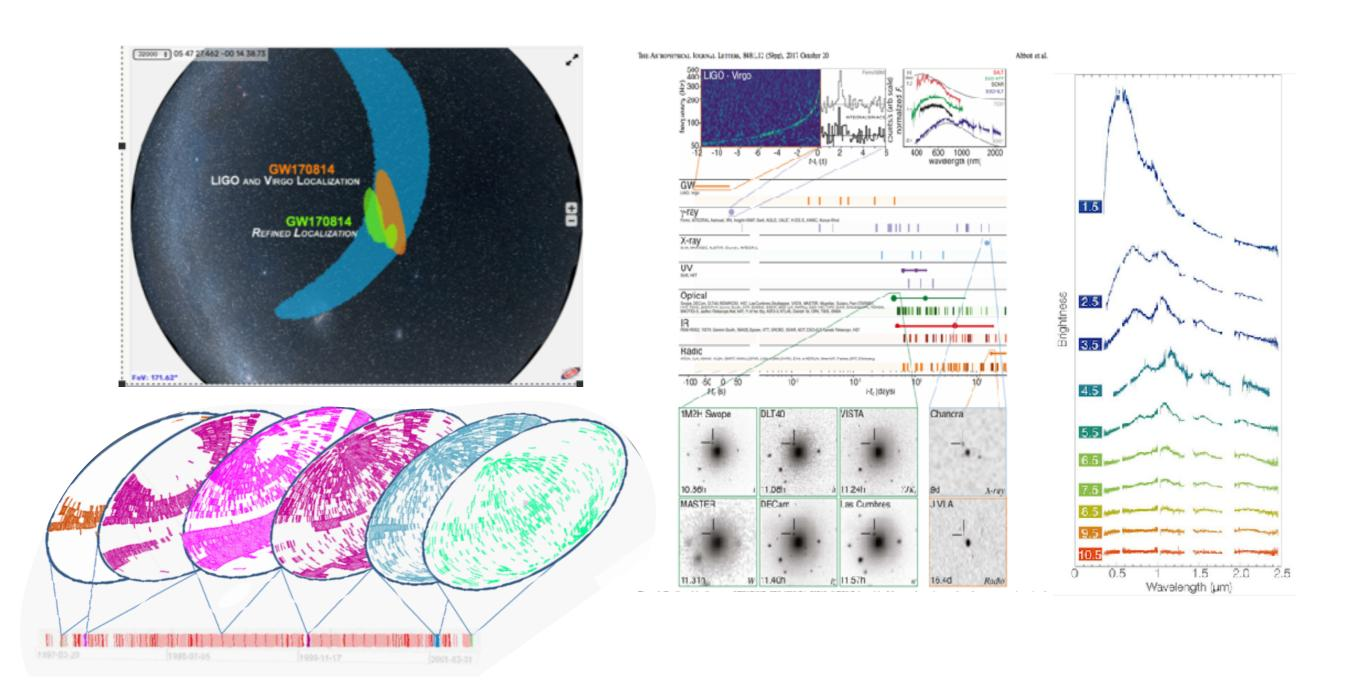
- "Defines the content and meaning of a standard information packet for representing, transmitting, publishing and archiving information about a transient celestial event, with the implication that timely follow-up is of interest"
  - Who: Identification of scientifically responsible Author
  - What: Event Characterization modeled by the Author
  - WhereWhen: Space-Time Coordinates of the event
  - How: Instrument Configuration
  - Why: Initial Scientific Assessment
  - Citations: Follow-up Observations
  - Description: Human Oriented Content
  - Reference: External Content

## Register your services

 Describe what data and computational facilities are available where, and once identified, how to use them.

The yellow pages

# In a multi-messenger landscape



### □ What else?

- Many more standards!
- Want to know more? Don't know what an acronym means?
- Have a look at the architecture document!
  - A summary of each standard plus a table with acronyms
- https://www.ivoa.net/documents/IVOAArchitecture/20211101/index.html

#### 9.9 SODA

The Server-side Operations for Data Access (SODA) (Bonnarel and Dowler et al., 2017) is an API for low-level data access or server side data processing. The initial version describes operations for extracting a subsection of a data file using astronomical coordinates; Future evolution is expected to include performing various kinds of operations: transformations, pixel operations, and applying functions to the data.

Acronym	Expansion
ADQL	Astronomical Data Query Language - standard
API	Application programming Interface
CDP	Credential Delegation Protocol - standard
CharDM	Characterisation Data Model - standard
ConeSearch	Cone Search - simple positional search service standard

#### Want to publish your data in the VO?

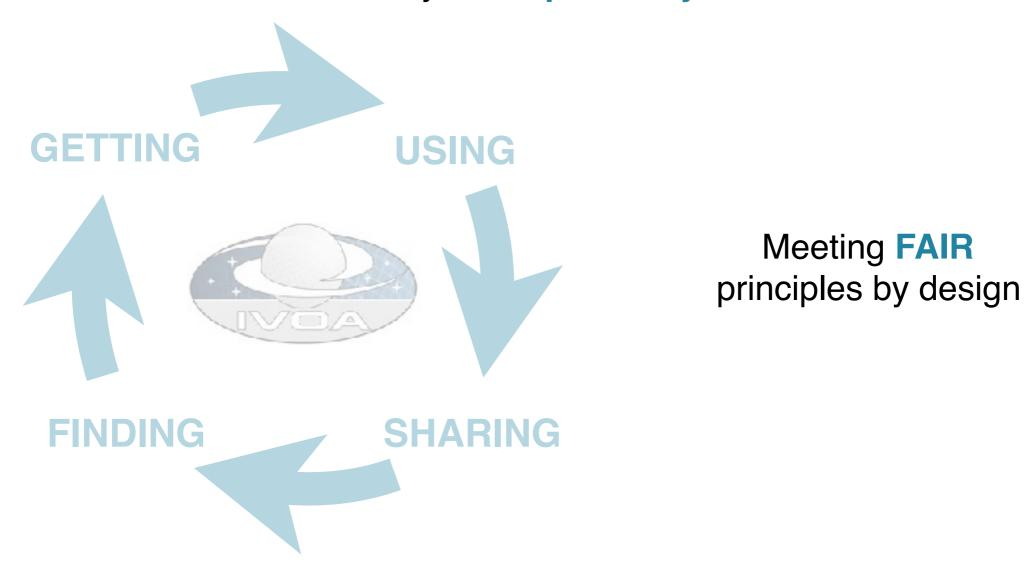
- Have a look here:
- https://wiki.ivoa.net/twiki/bin/view/IVOA/PublishingInTheVO
  - Check the Q&A section! (How do I publish images? spectra? catalogues or generic data tables?...)
- And come to the dedicated panel session

#### Tuesday April 26 - 15:00 UTC

Speaker	Title	Time
Ada Nebot	Summary of the Project Survey + Intro to the panel	10 + 2
Dongwei Fan	LAMOST and the China Virtual Observatory	10 + 2
Tamara Civera	Observatorio de Javalambre in Spain	10 + 2
Alberto Micol	European Southern Observatory	10 +2
Yan Grange	ASTRON - Netherlands Institute for Radio Astronomy	10 + 2
All	Open discussion	30

# Summary

The IVOA standards are built to enable access, discovery and ultimately interoperability



The IVOA needs the community to participate!

## Some useful links

- https://www.ivoa.net
- Docs : <a href="https://www.ivoa.net/documents/">https://www.ivoa.net/documents/</a>
- GitHub : <a href="https://github.com/ivoa">https://github.com/ivoa</a>
- Mailing list: <a href="https://www.ivoa.net/members/index.html">https://www.ivoa.net/members/index.html</a>
- Architecture: <a href="https://www.ivoa.net/documents/IVOAArchitecture/">https://www.ivoa.net/documents/IVOAArchitecture/</a>
   20211101/index.html